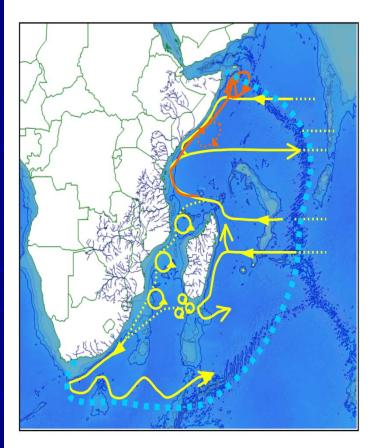
## NAIROBI CONVENTION: GEOGRAPHICAL COVERAGE

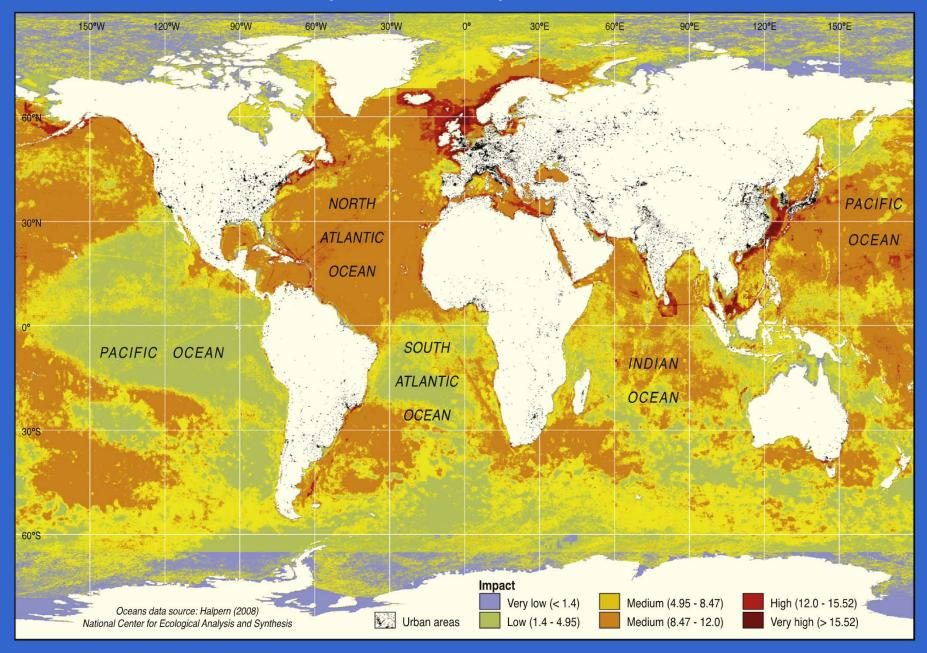


The Nairobi Convention area: Somalia -Republic of South and Island States in the Western Indian Ocean Convention :-15,000 km coastline; Diverse ecosystem population of over 178 million in 2007. 60 million live within 100 km of the Coast





#### Urbanization and impacts on Ecosystem Health





## NAIROBI CONVENTION

Nairobi Convention is a regional agreement with 3 protocols; Each requiring a set of reporting indicators

- i. <u>Protocol</u> concerning protected areas and wild fauna and flora in Eastern African region 1985;
- *ii.* <u>Protocol</u> concerning land based sources and activities of pollution adopted in April 2010;

#### iii.PROTOCOL CONCERNING LAND-BASED SOURCES AND ACTIVITIES IN THE WIO REGION

iv. <u>Draft-Protocol</u> concerning Integrated Coastal Zone Management in the Western Indian Ocean region (ICZM Protocol) is under development 2014







# Requirements for indicators and the mandate

Article 11: CP to establish Common Guidelines, Standards and Criteria

Article 16; Reporting exchange of and access to information

•Contracting Party shall, every two years, submit regular reports to the Organization containing information or measures adopted, **results obtained** implementation of convention.

CP to establish working groups as required to consider any matters concerning this Convention and its protocols;
CP to assess periodically the state of the environment in the Convention;







## Indicators

i. <u>Protocol</u> concerning protected areas and wild fauna and flora in Eastern African region 1985; Ecosystem health indicators; MPAs management effectiveness indicators Governance performance indicators

*ii.* <u>Protocol</u> concerning land based sources and activities of pollution adopted in April 2010; GEF supported WIO-LAB - need for Indicators on WATER QUALITY AND POLLUTION including inshore and offshore water quality, including river discharge

<u>Draft-Protocol</u> concerning Integrated Coastal Zone Management in the Western Indian Ocean region (ICZM Protocol) is under development

2014 ? ICM indicators; Socio-economic indicators Governance performance indicators WIO-LAB The -Global Environment Facility three types of indicators;

- **Process indicators** -, institutional, or policy reform..
- Stress reduction indicators
- Environmental status and socio-economic indicators reflect the changing state of the ecosystem ;







## National Reporting requirements

## Article 4: General obligations of the CPDecision CP7/5: Strengthening National Reporting

•*To adopt* the national reporting template to report to the Secretariat and Contracting Parties progress made in implementation of the Convention and its protocols.

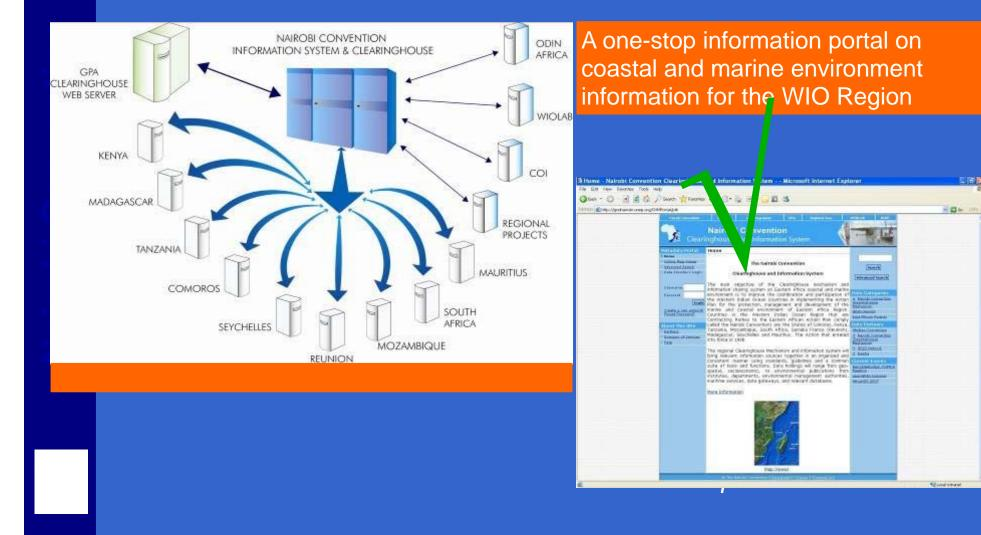
#### a)Provide names and contact details of national experts on:

- a) Wastewater management
- Marine Pollution
- Climate change
- Fisheries and aquaculture
- Marine protected areas
- Emergency response
- Coral reefs
- Mangroves
- Sea grass
- Coastal forests
- Maritime and Shipping

#### b) Plans/Policies/strategies/programmes



#### Nairobi Convention Clearinghouse Mechanism







### Regional Reporting examples

RDS IN THE MARINE AND COASTAL ENVIRONMENT OF THE NAIRO AREA: REGIONAL SYNTHESIS REPORT

ective

ng the status of birds and their habitats using spatial, tabula c data.

n on-line database of bird species listed in the Protocol a policy brief on birds as indicators of marine and coastal m health.

riority sites for protection and highlight habitats and marine areas in the Western Indian Ocean

e effects of climate change on the species of birds and their isted on the Protocol Concerning Protected Areas and Wild id Flora