

#### Ministry of Disadvantaged Areas Republic of Indonesia

### MAINSTREAMING DISASTER RISK REDUCTION AND CLIMATE CHANGE ADAPTATION INTO NATIONAL AND LOCAL DEVELOPMENT PLANNING IN INDONESIA

DR. SUPRAYOGA HADI (YOGAHADI@GMAIL.COM)

Deputy Minster for Special Region, Ministry of Disadvantaged Areas

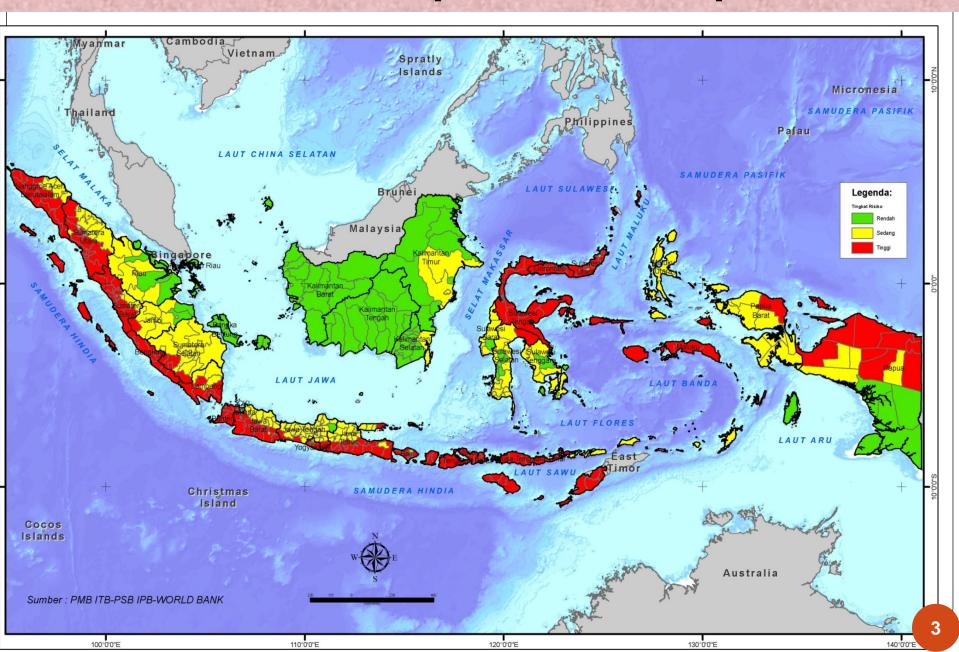
Expert Group Meeting on Strategies towards Building Resilience to Disaster in Asia and the Pacific

UN-ESCAP, Bangkok, 26 – 28 November 2013

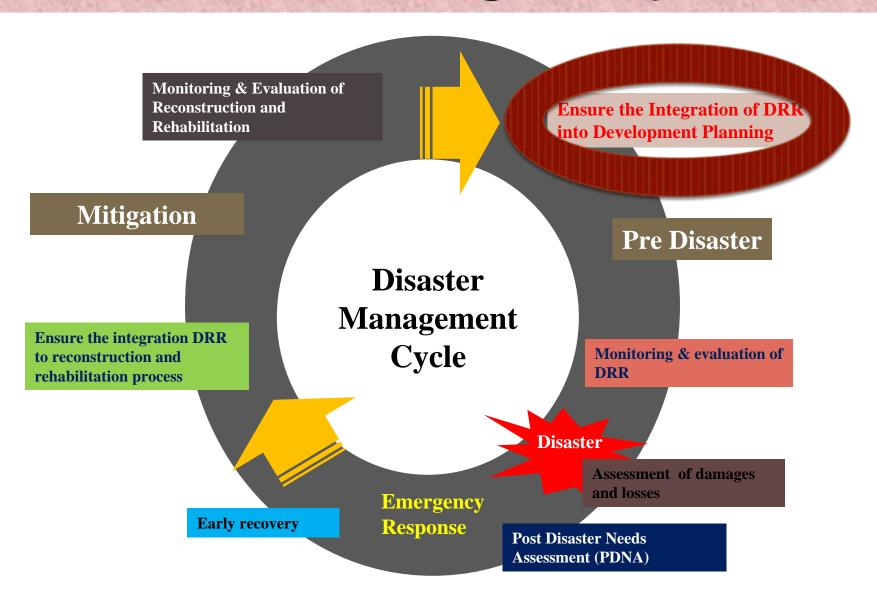
### **Indonesia as a Disaster Prone Country**

No.	Disaster Event	Date	Damages & Losses (Billion IDR)
1	Earthquake and Tsunami, Aceh	Dec 2004	41.400
2	Earthquake DIY & Central Java	May 2006	29.150
3	Mud Flod Sidoarjo	May 2006	7.300
4	Jabodetabek Flood , 2007	Feb 2007	5.184
5	Earthquake - West Sumatera	Mar 2007	1.080,7
6	Earthquake - Bengkulu and West Sumatera	Sept 2007	1.790.9
7	Flood and Landslide – East Java	Jan 2008	1.691.5
8	Earthquake in Tasikmalaya, West Java	Sept 2009	6.900
9	Earthquake, West Sumatera	Sept 2009	2.0867
10	Flash Flood in Wasior, West Papua	Sept 2010	280,58
11	Earthquake and Tsunami in Mentawai	Oct 2010	348,92
12	Mount Merapi Eruption	Oct 2010	3.628,71
13	Others	2004-2010	34.000
TOTAL			154.881,8

### Indonesia Earthquake Risk Map Index

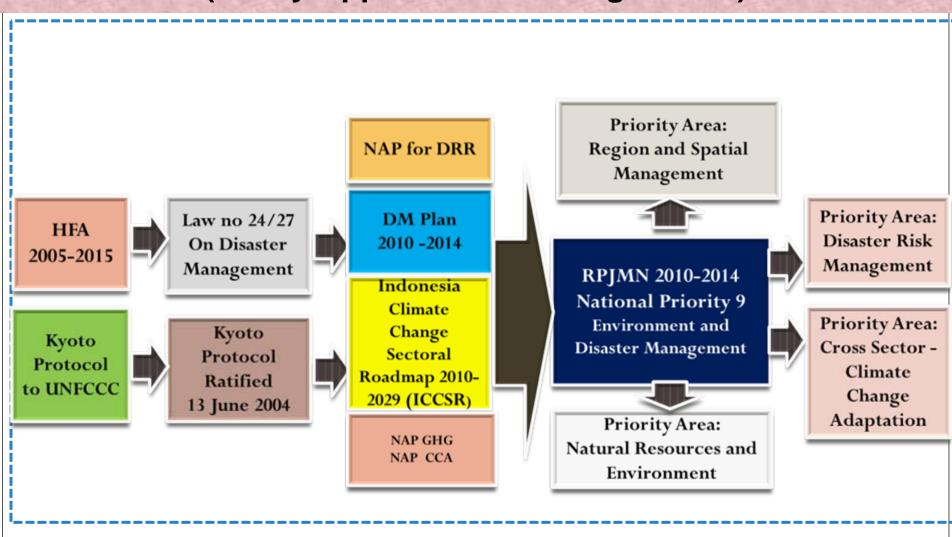


### Disaster Management Cycle



## DEVELOPMENT FRAMEWORK ON DRR AND CCA IN INDONESIA

(Policy Approach To Manage Risks)



## REGULATORY AND INSTITUTIONAL FRAMEWORK ON DDR AND CCA IN INDONESIA



- 1. Law No 24 year 2007 on Disaster Management
- 2. Law No 26 year 2007 on Spatial Planning
- 3. Law No 27year 2007 on Small Islands and Coastal Management
- 4. Government Regulation (GR) No 21/2008 on DM Operations, GR No 22/2008 on Funding & Management of Disaster Assistance, GR No 23/2008 on Participation of International Institutions and Foreign Non-Government Institution in DM
- 5. GR No 26 / 2008 on National Spatial Planning
- 6. Presidential Regulation No 8 / 2008 on NDMA (BNPB)
- 7. Ministry of Home Affairs Regulation No 46/2008 on BPBD Organization and Works Mechanism
- 8. Head of BNPB Regulation No 3/2008 on BPBD
- 9. Presidential Regulation No 61/2011 on National Action Plan-Greenhouse Gases



- 1. Establishment of BNPB
- 2. Establishment of BPBD in a number of provincial and district / city levels
- 3. Establishment on National/Local Platform on DRR
- 4. Establishment of National Council on Climate Change
- 5. Establishment of Mitigation Forum (led by DKP)

# DRR Mainstreamed into National Priority and Various Development Sectors within the Mediumterm Development Plan (MTDP/RPJMN) 2010 - 2014

### 11 National Priority in MTDP (RPJMN) 2010-2014:

- Government and Governance Reform
   Education
   Health
   Poverty Reduction
   Food Security
   Infrastructure

  Sector Development
  >>> Reduce vulnerability
- 7. Investment and Business
- 8. Energy
- 9. Environment and Disaster Management
- 10. Disadvantaged, Border, Outer Islands, and Post-conflict Regions
- 11. Culture, Creativity and Technology Innovation

### 10-2014 Objectives on Disaster Management

ing DRR into development policies and the national and regional level, supported by professional institutional disaster at the b-national and local levels community preparedness of DRR, through ng of community-based disaster risk ith attention to local wisdom ng of disaster emergency response with lief of humanity in the impacted areas of sters and social disorder ng rehabilitation and reconstruction in development for DRR perspective in saster areas