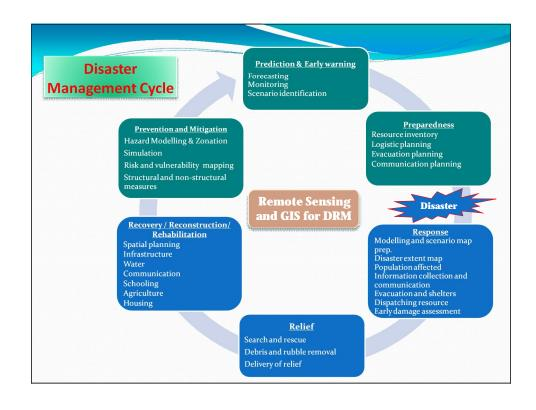
RS and GIS for DRR-Good Practices/lessons learnt in the SAARC region

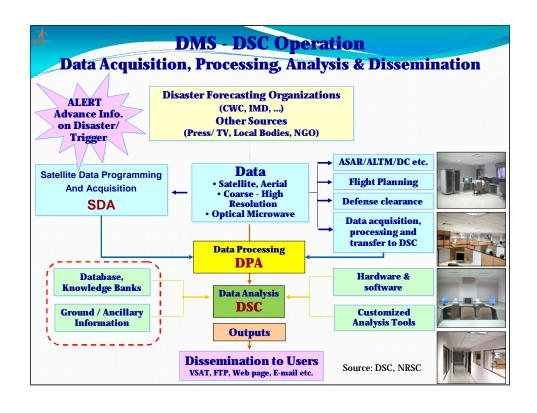
P.K. Champati ray,

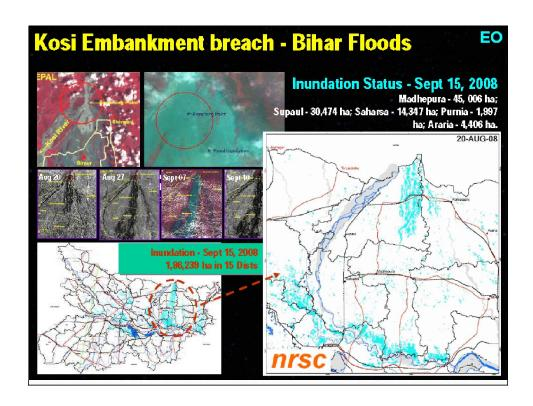
Head, Geosciences & Geohazards Dept.
IIRS

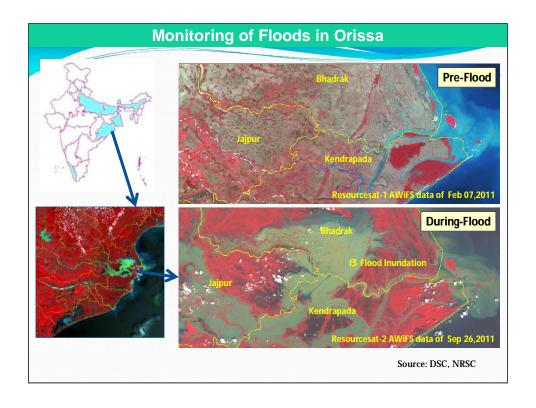
(Former Head, Geol. Disaster Div., SDMC, New Delhi)

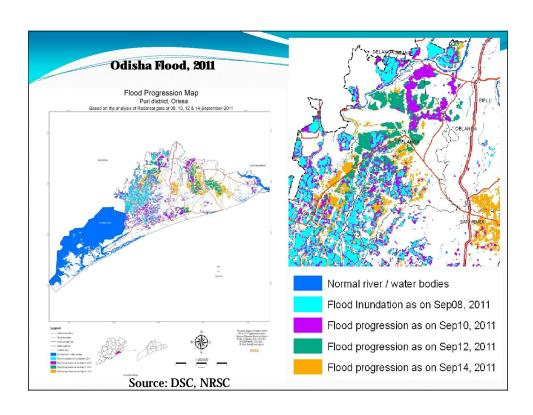
ESCAP-CSSTEAP Programme, 26 Aug 2013

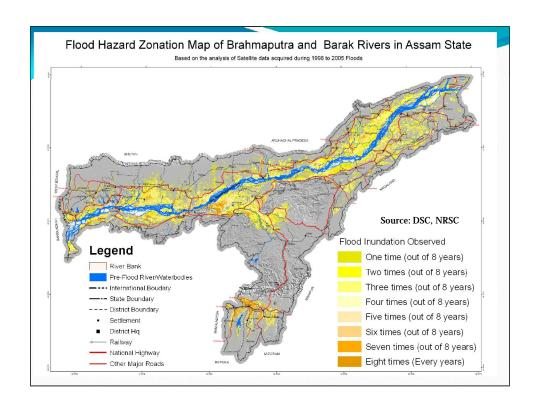


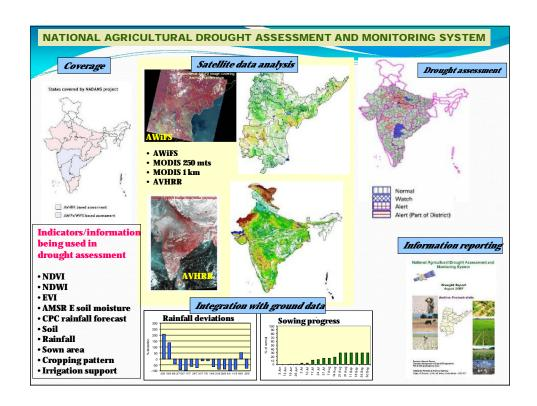







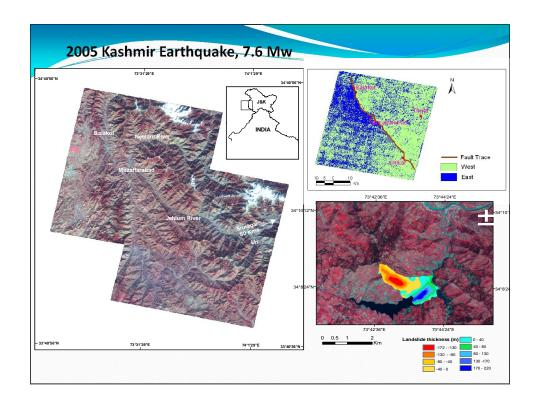


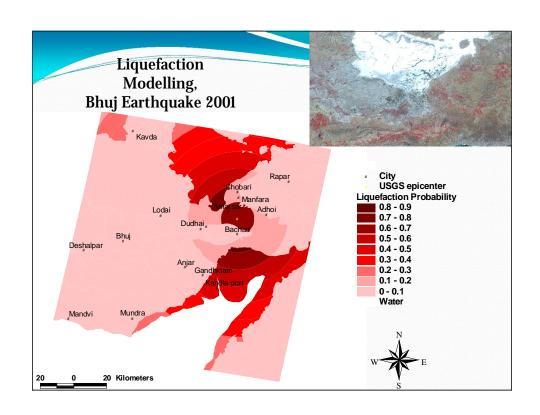















Landslide Hazard Mitigation

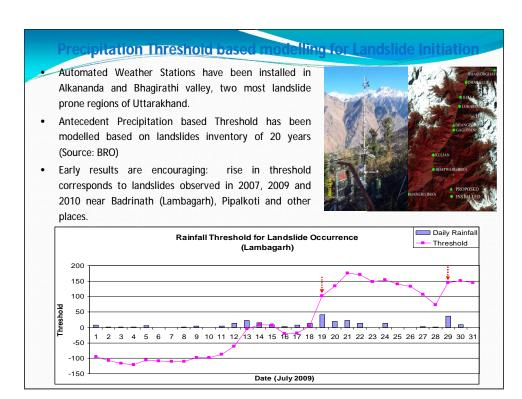
- Landslide **monitoring** using medium and high resolution satellite data products
- Landslide **movement** assessment using
- Predictive modelling for Landslide Hazard Assessment and Landslide Hazard Zonation
- Landslide deterministic modelling and Early Warning
- Seismicity Induced Landslide Modelling

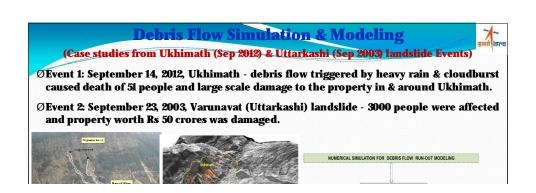












预览已结束, 完整报告链接和二维码如下:

https://www.yunbaogao.cn/report/index/report?reportId=5 6860

