
citizens series lging the urban div



são paulo a tale of two cities

SEADEFundação Sistema Estadual
de Análise de Dados



Study


cities & citizens series


bridging the urban divide

são paulo a tale of two cities









Copyright © United Nations Human Settlements Programme (UN-HABITAT), 2010 São Paulo: A Tale of Two Cities

All rights reserved UNITED NATIONS HUMAN SETTLEMENTS PROGRAMME P.O. Box 30030, GPO, Nairobi, 00100, Kenya

Tel.: +254 (20) 762 3120,

Fax: +254 (20) 762 4266/4267/4264/3477/4060

E-mail: infohabitat@unhabitat.org

www.unhabitat.org

DISCLAIMER

The designations employed and the presentation of material in this publication do not imply the expression of any opinion whatsoever on the part of the Secretariat of the United Nations concerning the legal status of any country, territory, city or area or of its authorities, or concerning the delimitation of its frontiers or boundaries or regarding its economic system or degree of development. The analysis, conclusions and recommendations of this publication do not necessarily reflect the views of the United Nations Human Settlements Programme (UN-HABITAT), the Governing Council of UN-HABITAT or its Member States. Excerpts may be reproduced without authorization, on condition that the source is indicated.

HS Number: HS/103/10E

ISBN Number:(Volume) 978-92-1-132214-9 ISBN Number(Series): 978-92-1-132029-9

This book was prepared under the overall guidance of the Director of MRD, Oyebanji Oyeyinka and the direct coordination of Eduardo Moreno, Head of City Monitoring Branch. The book primarily uses data prepared by the São Paulo-based, Fundação Sistema Estadual de Análise de Dados (SEADE) in collaboration with UN-HABITAT under the technical coordination of Gora Mboup, Chief of the Global Urban Observatory . In the SEADE team, thanks go to Felícia Reicher Madeira (Director), Maria Alice Bezerra Cutrim, Nádia Pinheiro Dini, Paulo de Martino Jannuzzi, and Sônia Nahas de Carvalho.

Chapters and Special Features of this book were prepared by Christopher Horwood, Consultant of MRD. Other contributors are Luciana Benatti, Renato Cybalista, POLIS Institute, São Paulo and Sarah Feldman, University of São Paulo, Zoe Flood and Patricia Samora (USP). Editorial support by Darcy Varney

Additional thanks and acknowledgements are due to the many academics, government officials, architects, urban planners, independent analysts and journalists in São Paulo who offered their time, observations and advice for the development of this book. Some of those who met with and communicated with the author are quoted in different sections of the publication. Series concept design by Christopher Horwood. Book design and layout was by Eugene Papa and printed at UNON: Nairobi, Publishing Services Section, ISO 14001:2004 - certified.

Table of Contents

Overview and Executive Summary	X
Introduction: Understanding Urban Dynamics Inside Cities	xvi
Chapter 1. The Dynamics of Division:	1
Chapter 2: Urbanising São Paulo	13
Chapter 3. Division through Exclusion:	21
Chapter 4. A Tale of Two cities:	31
Chapter 5. The Potential of Policy to Bridge the Urban Divide	87
Chapter 6. The Challenges Ahead	99
Endnotes	108
special features special feature 1	
special reature i definitions and methodology UN-HABITAT internationally agreed-upon definition of slums	108
special feature 2 slums, favelas, cortiços and other definitions	110
special feature 3 cortiços: slumming it in the centre	112
special feature 4 favelas: the solution of last resort	114
special feature 5 housing deficit and empty buildings in são paulo	116
special feature 6 CDHU: Company of Housing and Urban Development of the State of São Paulo	118
special feature 7 slum upgrading 1 — paraisópolis: inclusion through top-down urbanization	120
special feature 8 evicting são paulo's cortiços or just cleaning up the city? stark juxtapositions and the problem of luz	122
special feature 9 slum upgrading 2 — guarapiranga and billings: when necessity drives urban priorities	124
special feature 10 not just a megacity: são paulo's global city transformations?	126
special feature 11 the jardim edite case: squeezing out the poor	128

special feature 12 keeping the struggle alive: housing activists and substantive citizenship	130
special feature 13 the retrenchment of the rich: alphaville versus dystopia	132
special feature 14 demonising the slums: stigmatisation as the last barrier?	134
special feature 15 unified educational centres: constructing citizenship in the periphery?	136
special feature 16 violence in são paulo: organised crime, corruption and the police	138
special feature 17 SEHAB and mapping são paulo's housing needs	140
special feature 18 critical instruments for urban policy towards an inclusive city	142
special feature 19 forced evictions in são paulo: housing rights and wrongs	144
vox paulistanos	
vox paulistanos 1 new house, new life in villa nova jaguaré*	xix
vox paulistanos 2 disconnected neighbourhoods: the modern malaise?	10
vox paulistanos 3 hard work: the tangible benefits	11
vox paulistanos 4 from tenament to self-help apartments: casarão celso garcia	26
vox paulistanos 5 the curse of unplanned growth: traffic and transport	28
vox paulistanos 6 fighting inequalities: the struggle continues	82
vox paulistanos 7 surviving informality just	84
vox paulistanos 8 frightened to leave home	96
vox paulistanos 9 beyond paraisópolis	97
vox paulistanos 10 waiting for eviction: an uncertain future	

maps:

map 1:	Living areas according to income in the MSP: showing the centre-periphery dichotomy
map 2:	Household income distribution in MSP showing concentration of wealth in the centre
map 3:	Health inequalities through infant mortality rates in MSP (1999)
map 4:	Connection to the main water network in MSP (2000)
map 5:	Head of family level of education- showing social spatial divisions in the MSP (2000)
map 6:	Number of civilians killed by police in MSP, by district (1980-2006)
map 7:	Number of homicides per 100,000 people by district in MSP (1999)
map 8:	Areas of substandard housing in MSP and illustrating spatial concentrations.(2000)
map 9:	Concentrations of people per room in MSP (2000)

tables:

- table 4.1: Division of monthly family income in the MRSP, by categories of minimum salaries (MS), as per 2006 SEADE survey
 table 4.2: Gross earnings from principle income source expressed in minimum salaries and cross-tabulated between vulnerable and non-vulnerable households
- table 4.3: Earnings from additional income (informal, second income, part-time, private business, etc.) expressed in minimum salaries and cross-tabulated between vulnerable and non-vulnerable households
- table 4.4: Per capita income in households in *cortiços* and *favelas* and those outside these settlements in MRSP
- table 4.5 Access to water and sanitation in Brazil, as recorded by the World Health Organization and UNICEF
- table 4.6: Unemployment levels as a percentage of the workforce in Municipal São Paulo.
- table 4.7: Comparing proximity to selected services and facilities between *cortiços* and *favelas* and noncortiços and *favelas* locations in São Paulo (as reported by families involved in the survey)
- table 4.8: Surveyed popular opinion and perception of police protection and presence in MSP and MRSP
- table 4.9: Differences between those living in *favelas* or *cortiços* and those outside these settlements on selected living conditions criteria, MSP
- table 4.10: Possession of consumer goods: Household appliances, vehicles and recreational items, by cortiços

预览已结束, 完整报告链接和二维码如下:

https://www.yunbaogao.cn/report/index/report?reportId=5_19028

