

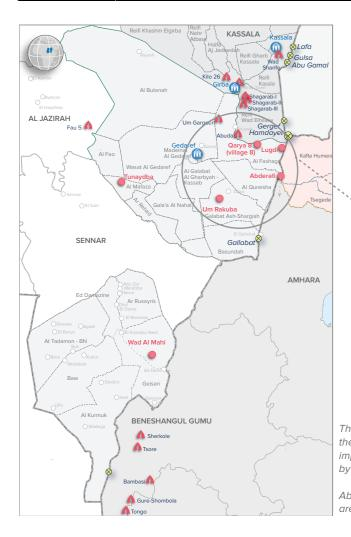
## Area Profile

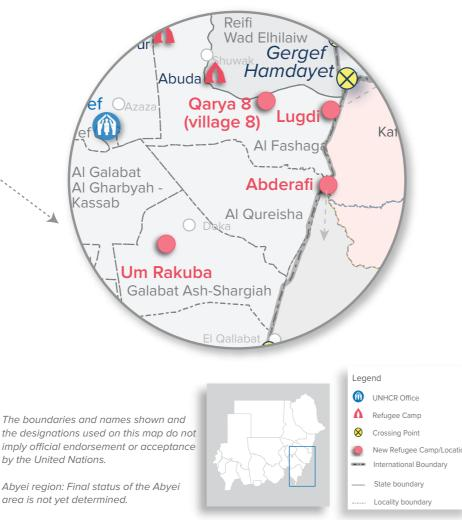
In response to the new Ethiopia Emergency Situation (started beginning of November, 2020) and the new Ethiopia influx in eastern Sudan; UNHCR Information Management team conducted an area profiling (GIS) mission to Kassala and Gedaref states in order to a have a quick assessment and mapping the facilities available in the new camp, entry points, reception centers and transit centers to better present the facilities available on the ground and analyze the gaps and needs for better response.

## Humanitarian Charter and Minimum Standards in Humanitarian Response (in Emergency) Minimum Sphere Standards for Water Supply and Latrine

Sphere Handbook

Sector	Key Indictor	Target
Water Supply		Minimum of 15 litres per person per day
	domestic hygiene per household	
	Maximum number of people using water-based	250 people per tap (based on a flow rate of 7.5
	facility	litres/minute)
		500 people per hand pump (based on a flow rate
		litres/minute)
		400 people per open hand well (based on a flow i
		12.5 litres/minute)
	Distance from any household to the nearest waterpoint	<500 metres
	Queuing time at water sources	<30 minutes
Latrine	Ratio of shared toilets	Minimum 1 per 20 people
	Distance between dwelling and shared toilet	Maximum 50 metres










Note: The above information is subject to be change as this is an ongoing exercise and depend on the improvement of facilities on the sites (since this is Phase 1 of the Camp construction).

## SUDAN: EASTERN SUDAN **Ethiopia Situation - Camp, Transits and Reception Centres Profile**

as of 8 December 2020



## Lugdi (Entry Point)



### Note:

Refugees arriving Ludgi(Entry Point) are transported to Village 8 which serves and a camp and transit center.

UNHCR conducts daily convoys of refugees from Hamdayet, Village 8 and Abderafi(Ethiopia) to Um Rakuba Camp.

我们的产品





# 预览已结束, 完整报告链接和二维码如下

https://www.yunbaogao.cn/report/index/report?reportId=5\_17575